

2016 Census Bulletin: Families, Households and Marital Status

Kingston, Ontario – Census Metropolitan Area (CMA)

The 2016 Census Day was May 10, 2016. On August 2, 2017, Statistics Canada released its fourth data set from the 2016 Census, the Families, households and marital status counts. Data was also released on Language, which will be summarized in a separate report.

This summary reflects the Kingston CMA geographic boundaries which include the following Census Sub Divisions (CSDs); City of Kingston, South Frontenac, Frontenac Islands and Loyalist Township.

Who is counted in the Census?

In the Census, persons are counted in their "usual place of residence" defined as the dwelling in which the person usually lives.

- Persons refer to permanent residents (Canadian citizens, landed immigrants) and non-permanent residents (refugee claimants, persons from another country with a work or study permit and family members living here with them).
- Not included in the Census count are government representatives from other countries attached to embassies; members of armed forces from other countries stationed in Canada; residents of other countries visiting Canada temporarily (visitors on vacation or business with or without a visitor's permit).
- For those with no residence (homeless population), they are counted where they stayed on the reference day of May 10, 2016
- The usual residence for students is that of their parents, if they return to live with their parents during the year even if they live elsewhere while attending school or working at a summer job. Therefore, many of the more than 30,000 postsecondary students attending Queens, St. Lawrence and RMC full-time and parttime are not counted in the Kingston population numbers. This difference was factored into changes in municipal electoral boundaries for the 2014 election.
- The usual residence for those who have lived in an institutional "collective dwelling" for six months or more is the location of the collective dwelling. These include correctional institutions, hospitals, nursing homes, group homes, chronic and long term care hospitals.
- Those residing temporarily in student residences, military barracks, and hospitals that have a usual place of residence elsewhere in Canada are counted in their home community.

- Canadian government employees, including Canadian Armed Forces personnel, residing outside Canada determine a geographic location for their usual place of residence using the address they used for election purposes or their last permanent address.
- Although Statistics Canada makes a great effort to count every person, in each Census a number of people are left out for a variety of reasons. For example, people may be travelling, some dwellings are hard to find, and some people simply refuse to participate. Statistics Canada uses the Census counts to produce a net 'undercoverage' to determine a rate of those that might have been missed to help produce the population estimates. The Census counts are not adjusted for undercoverage. There was a 97% return rate for the Census in Kingston CMA.

Households Characteristics

- Household refers to a person or groups who occupy the same dwelling and do not have another usual place of residence. This summary will focus on private households.
- Census family refers to a married or common law couple (including same sex couples) and with or without children, of either or both partners. Lone parents living with at least one child and children living with grandparents with no parents present are also census families. Children may be by birth, marriage, or adoption as long as they live in the same dwelling and do not have a spouse or child living in that dwelling.
- In 2016, the number of households in Kingston CMA was 67,915, growing 3% since 2011.
- Within one household census families; there was growth in the last 5 years in couple families without children (5%) and lone parent families (3%); there was a decline in the number of couple families with children (-4%).
- City of Kingston had the largest growth in one household census families with children (both couples and lone parent) from 2011 to 2016. Frontenac Islands had the largest growth of families without children.
- Multigenerational households, although only represents 2% of all households in 2016, had significant growth over the last 10 years (20%).
- The number of individuals living alone was the second fastest growing type of households in Kingston CMA by 5.7% or just over 1,000 individuals since 2011 and 16% over the last 10 years.
- Loyalist had the largest growth in private households, as well as the largest growth in individuals living alone over the last 5 years (19.7%).

Figure 1: Households by Household Type, 5 and 10 year Percent Change, Kingston CMA, 2006-2016

							5 Year Ch	nange	10 Year Change		
	2006		2011		2016		2011-2016		2006-2016		
Kingston CMA	#	%	#	%	#	%	#	%	#	%	
Total Private Households	62045		65965		67915		1950	3.0	5870	9.5	
One Census family households	39445	63.6	40545	61.5	43695	64.3	3150	7.8	4250	10.8	
Couple Census Families without children	17090	27.5	18300	27.7	19245	28.3	945	5.2	2155	12.6	
Couple Census Families with children	17230	27.8	16455	24.9	15825	23.3	-630	-3.8	-1405	-8.2	
Lone Parent	5125	8.3	5795	8.8	5945	8.8	150	2.6	820	16.0	
Multigenerational households	1125	1.8	1210	1.8	1345	2.0	135	11.2	220	19.6	
Other Census family households	1715	2.8	2035	3.1	2260	3.3	225	11.1	545	31.8	
Non-Census family Households	19,760	31.8	22195	33.6	23,295	34.3	1,100	5.0	3535	17.9	
One Person Households (living alone)	17100	27.6	18800	28.5	19870	29.3	1070	5.7	2770	16.2	

Figure 2: Households Type by CSD and Percent Change, Kingston CMA, 2011 - 2016

9						One	Census	Family I	Houshold	s					
	Total Private Households		Couple Families without Children			Couple Families with Children			Lone Parent Families			Non-Census Family - One person Households			
	2011	2016	5 Year Change	Del Monde	2016	5 Year Change	2011	2016	5 Year Change	200000	2016	5 Year Change	The second	2016	5 Year Change
City of Kingston	52,415	53,520	2.1%	13,450	14,615	8.7%	12,130	17,920	47.7%	4,790	6,145	28.3%	16,490	17,195	4.3%
Frontenac Islands	780	785	0.6%	330	365	10.6%	210	215	2.4%	35	40	14.3%	170	180	5.9%
South Frontenac	6,805	7,190	5.7%	2,455	2,695	9.8%	2,350	2,270	-3.4%	400	440	10.0%	1,055	1,185	12.3%
Loyalist	5,970	6,430	7.7%	2,070	2,205	6.5%	1,745	1,820	4.3%	560	565	0.9%	1,090	1,305	19.7%
Kingston CMA	65,965	67,915	3.0%	18,305	19,245	5.1%	16,435	15,825	-3.7%	5,790	5,945	2.7%	18,800	19,870	5.7%

Family Size and Marital Status

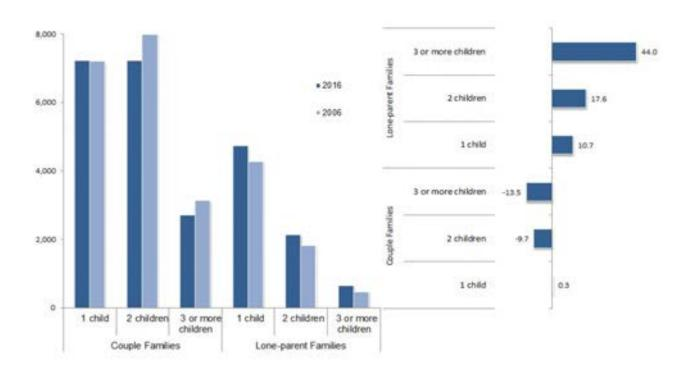
- In 2016 there were 45,555 census families in Kingston CMA, a growth of 2% (905) from 2011 and 6% (2555) growth over the last 10 years.
- Largest growth in families has been in the areas surrounding the City of Kingston in South Frontenac and Loyalist Townships. There has been a decline in the number of families in Frontenac Islands.
- Over the last 10 years there has been a decline in the number couple families with 2 or more children.
- The number of lone parent families has grown by 16% over the last 10 years with overall growth in the number of children per family, and significant growth in the number of lone parent families with 3 or more children over the last 10 years.

- Within Kingston CMA, 46% (63,540) individuals over the age of 15 years indicated they were married, 11% (14,960) common law and 43% (58,765) indicated they were not married and not living common law.
- Of those not married or not living common law, 62% had never been married,
 16% were divorced, 14% widowed and 8% separated.
- In 2016, there were 415 same sex couples in Kingston CMA, a 17% growth over the last 5 years. 60% of same sex couples were in common law relationships.

Figure 3: Number of Census Families by CSD and 5 - 10 year Percent Change, Kingston CMA, 2006 - 2016

82							5 Year Ch	nange	10 Year Change		
	2006		2011		2016		2011-2016		2006-2016		
	#	%	#	%	#	%	#	%	#	%	
City of Kingston	32075	74.6	33385	74.8	33865	74.3	480	1.4	1790	5.6	
Frontenac Islands	610	1.4	610	1.4	595	1.3	-15	-2.5	-15	-2.5	
South Frontenac	5660	13.2	5800	13.0	6030	13.2	230	4.0	370	6.5	
Loyalist	4650	10.8	4840	10.8	5070	11.1	230	4.8	420	9.0	
Kingston CMA	42995		44645		45550		905	2.0	2555	5.9	

Figure 4: Number of Children in Census family and 10 year Percentage Change, Kingston CMA, 2006 – 2016

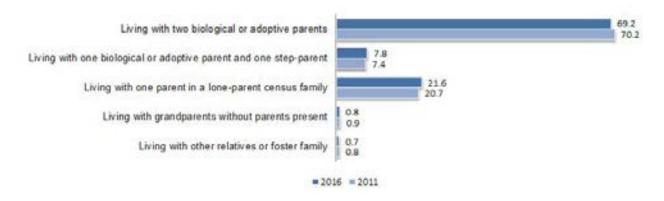


Family Characteristics

Families with children 0 to 14 years of age

- In 2016, 23,910 children under the age of 15 lived in Kingston CMA. Although the majority (69.2%) of these children lived in families with two biological parents or adoptive parents, this was a slight decline from 5 years earlier in 2011.
- In 2016, lone parent and stepfamilies were the only type of family structure that saw an increase since 2011.
- A larger proportion of lone parent families lived in the City of Kingston than in another area of Kingston CMA. There was an increase in all family types in Loyalist and an overall decrease in Frontenac Islands.
- Throughout Kingston CMA there was a decrease in the number of children living with other relatives or foster families since 2011.

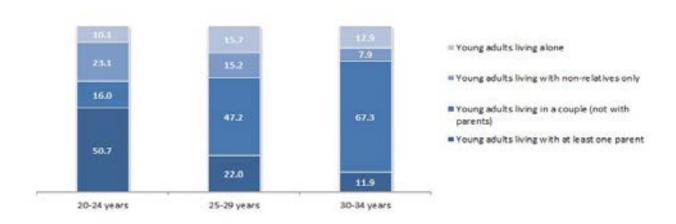
Figure 5: Percentage of Children aged 0 to 14 years by Family Structure, Kingston CMA, 2011 – 2016



Families with young adults 20 to 34 years of age

- Within Kingston CMA, there were 31,620 young adults aged 20 to 34 in 2016, a 1% growth over the last 5 years
- Almost a third (27.5%) of young adults 20 to 34 years were living with at least one parent in 2016, compared to 26.3% in 2011. This is rate is lower than the province of Ontario (39.5%).
- Of the young adults 20 24 years of age, 50.7% were living at home with a parent. This proportion decreases with age.
- In 2016, 32% of young adults aged 20-29 were living in non-census families, either on their own or with non-relatives
- The proportion of individuals living as a couple (not with a parent) significantly grew within the age range of 25-29 years.

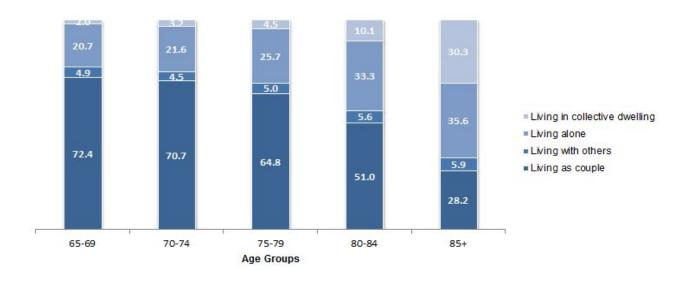
Figure 6: Percentage of Living Arrangements by Young Adults aged 20 to 34 years, Kingston CMA, 2016



Families with older adults 65 years and over

- In 2016, there were 31,270 individuals over the age of 65, a 20% growth since 2011.
- There were 29,020 (93%) living in private households in Kingston CMA, with 64% living as a couple, 26% living alone and 5% living with others.
- In 2016, 2,255 (7%) individuals over the age of 65 lived in a collective dwelling.
- The proportion of older adults living alone increased with age, in 2016 35.6% of individuals over the age of 85 were living alone.

Figure 7: Percentage of Living Arrangements by Older Adults Aged 65 and Over, Kingston CMA, 2016



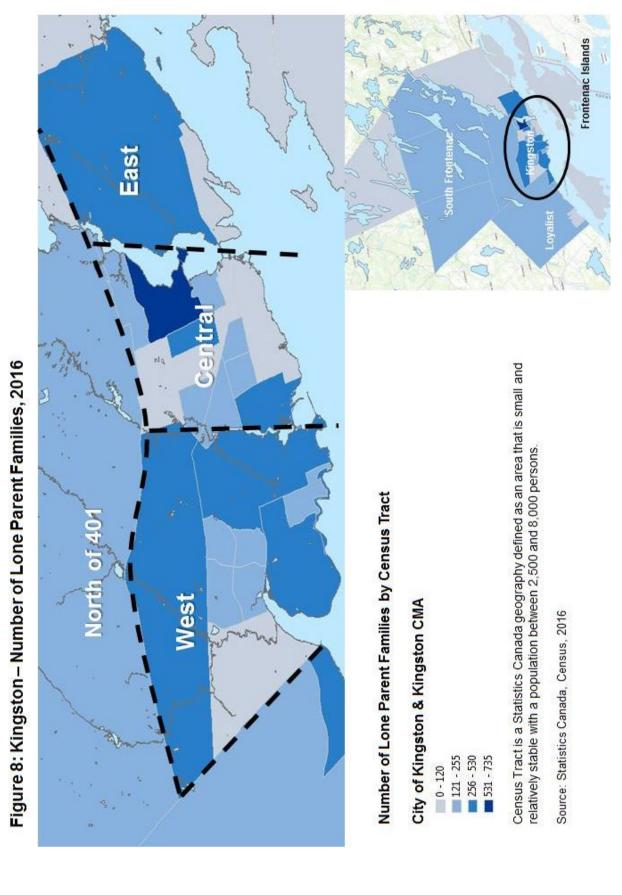
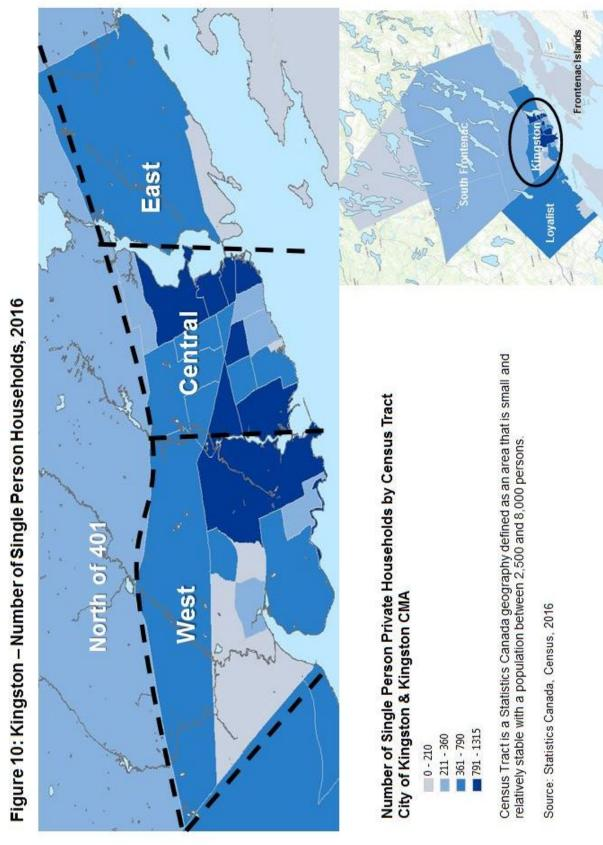


Figure 9: Kingston – Number Individuals 25 years and over living within Parental Household, 2016 Census Tract is a Statistics Canada geography defined as an area that is small and relatively stable with a population between 2,500 and 8,000 persons. Number single adults aged 25 years and over living within parental North of 401 City of Kingston & Kingston CMA Source: Statistics Canada, Census, 2016 households by Census Tract. West 141 - 230 86 - 140 36 - 85



This document is available in alternate format upon request by contacting contactus@cityofkingston.ca or 613-546-0000.